Conclusions

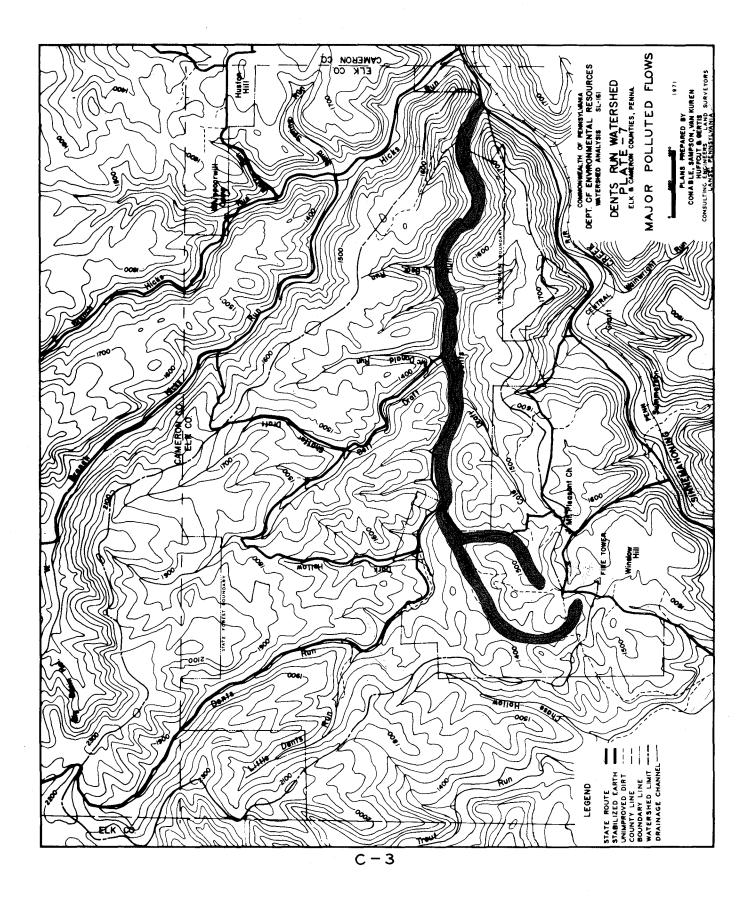
A. BASIN DIVISION

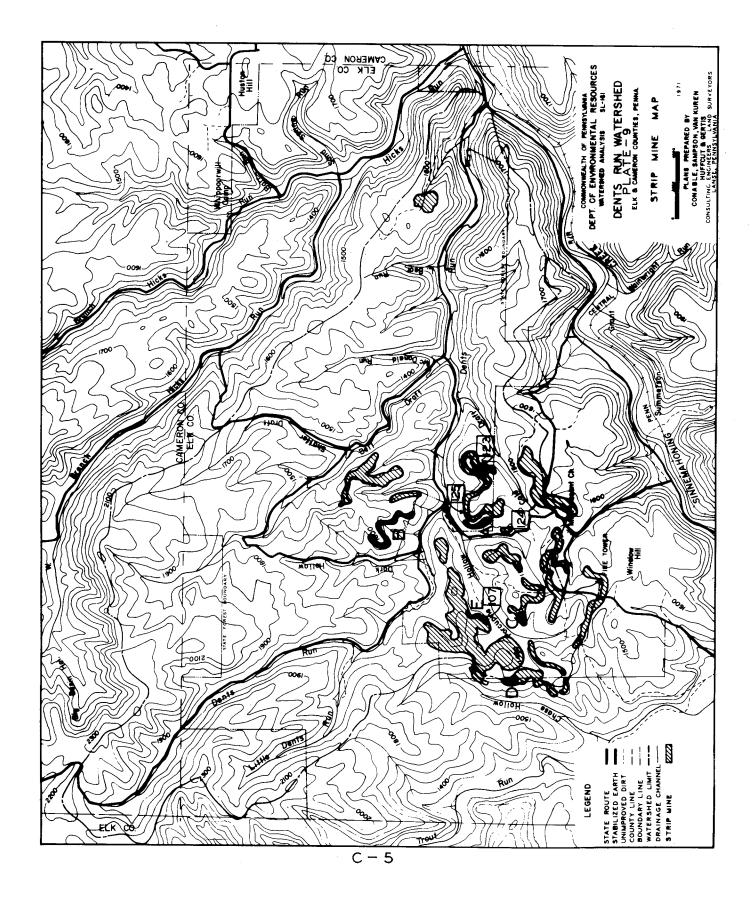
The Dents Run Watershed area has been divided into nine subregional "areas or basins as described before and shown on Plate 5. Compiled data emphatically indicates the Porcupine Hollow sub-basin as being the primary contributor to the pollution in Dents Run. The average daily acid load from Porcupine Hollow, as measured at Station 21, was 3,676 pounds, 94% of the total average daily acid load of 3,898 pounds contributed to Dents Run by tributary streams. The balance was contributed by Cole Draft and four small tributaries to Dents Run from the ridge separating Dark Hollow and Bell Draft, and measured at Stations 19, 19A, 26, 27 and 28. The remaining sub-basins were generally alkaline. The seeming incongruity that the average daily acid load of Porcupine Hollow was 109% of the average daily acid load at the mouth of Dents Run, and that-of Cole Draft and the larger of the two small tributaries listed above was

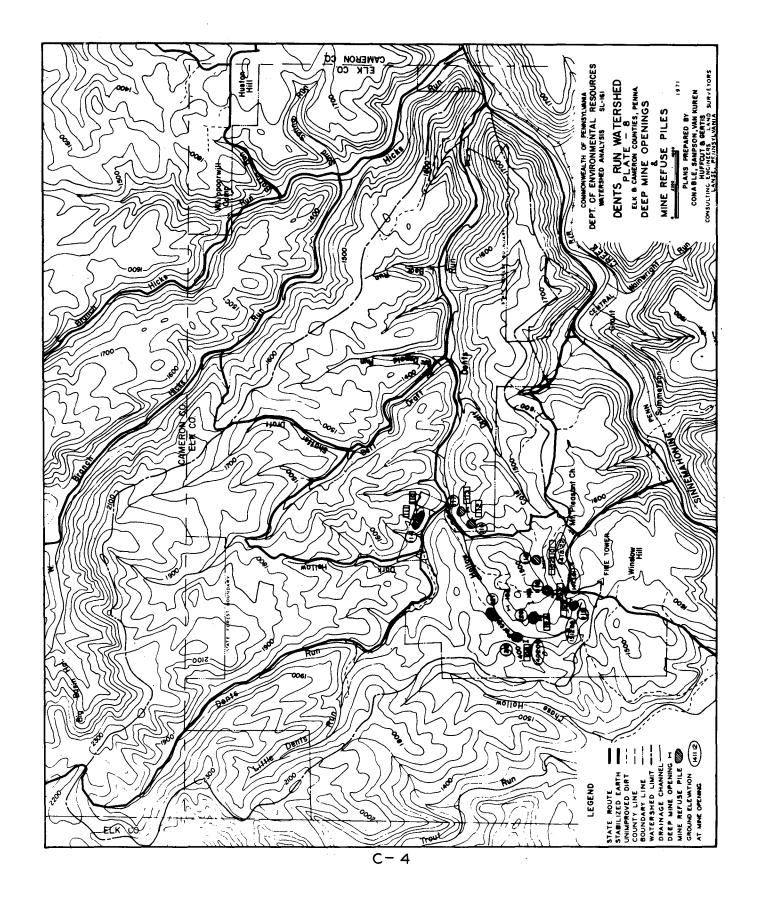
6% of the average daily acid load at the mouth of Dents Run or a total average daily acid load from these contributing sub-basins of 115% of the average daily acid load in Dents Run measured at the mouth of Dents Run at Station 1, is due to the neutralizing effect of the alkalinity of other sub-basins and tributaries. Data Sheets in Appendix E reveal alkaline flows from Station 2, 3, 4, 5, 6, and 7, tributaries entering Dents Run downstream from Cole Draft and Porcupine Hollow. The flow in Dents Run upstream from Porcupine Hollow measured at Sampling Station 18A is alkaline, as are other upstream tributaries-such as Dark Hollow and Little Dents Run. It is evident that neutralization is occurring accounting for the difference between the daily acid load contributed to Dents Run and that measured at the mouth of=Dents Run. We will express percentages of acid loads as based on. the measured acid load from a given source compared to the total average daily acid load contributed to Dents Run by its tributaries of 3,898 pounds as measured at Stations 19, 19A, 21, 26, 27 and 28. This generates a more realistic evaluation than using the acid load as-measured at the mouth of Dents Run after neutralizing action of other contributing sub-basins has taken place.

B. POLLUTION SOURCES:

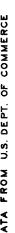
There are four major sources and approximately twenty-one minor sources contributing to the pollution of Dents Run with all of the major sources located in Porcupine Hollow sub-basin. Three of the four major sources, 103, 108 and 109, are abandoned deep mines, and one, 107, is an active strip mine located on private property. Sixteen of the twenty-one minor sources, 101, 102, 104, 105, 106, 112, 113, 115, 116, 117, 118, 119, 120, 121, 122, and-125 are also located in Porcupine Hollow sub-basin. Three, 110, 111 and 114, are located in Dents Run basin between the confluence of Dark Hollow with Dents Run and the confluence of Porcupine Hollow with Dents Run and two, 123 and 124, are located in Cole Draft sub-basin. Of the minor sources nine, 101, 102, 104, 105, 106, 110, 111, 112 and 113, are abandoned deep mines and of the remaining twelve, nine, 114, 115, 116, 117, 118, 119, 120, 121 and 122 are mine refuse piles, three, 123, 124 and 125, are abandoned strip mines. Major pollution flows are shown on Plate 7 and the locations of pollution sources are shown on Plates 8 and 9.

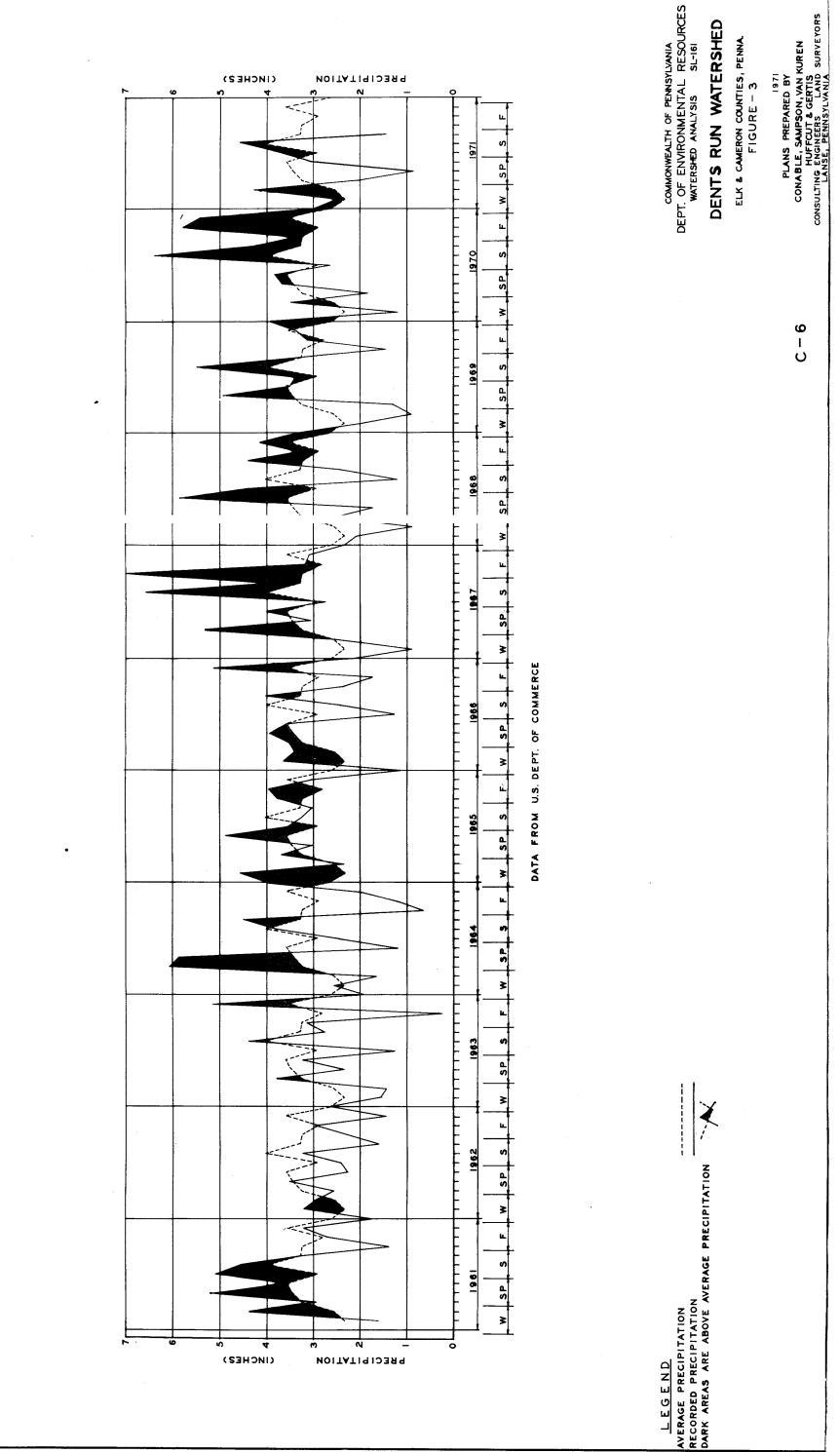






. .





C. SURFACE DRAINAGE:

During the months of June, July and August of 1971 and for the first half of the month of September, 1971, precipitation in the basin was below average as indicated in Figure 3, and stream flows were, therefore, below normal. Normal surface drainage in the area has been disrupted by strip mining, particularly in the Porcupine Hollow and Cole Draft area and to a certain extent in the main Dents Run basin between Dark Hollow and Bell Draft.

No surface water was observed entering deep mine shafts, only being discharged there from. All deep mines which are discharging a heavily pollutant effluent are located in immediate proximity to strip mines. It is our conclusion that the major portion of the flows emitting from these deep mines is water entering the deep mines as a result of strip mining activity where the strip mine areas have not been properly recontoured.

Deep mine refuse piles affect the pollution contribution to the streams during rainfall periods. Removal of these refuse piles would reduce pollution during rainfall and, by using the piles as borrow material for filling, strip mine areas can accomplish a second purpose.

Surface drainage was significant during periods of rapid surface runoff due to sudden rainstorms. Such runoff did not have a diluting effect on the acidity of Dents Run as measured in Mg/L. This value remained constant for all practical purposes indicating

that runoff from strip mine areas was highly acid in content

C-8

for reasons stated previously in the geological report. Also, in some of the strip mine areas surface water ponds, eventually percolating into the soil and becoming sub-surface water.

In our opinion, slugging was not a significant factor in stream pollution. The acidity of the stream as expressed in mg/l remained essentially constant regardless of stream flow. Acid load expressed in pounds per day did vary directly with stream flow but in direct proportion to the measured flow.

D. SUB-SURFACE DRAINAGE:

The geologic structure controls sub-surface drainage as previously described. A comparison of the strip mine map (Plate 9) with the contour map of the Clarion Coal (Type A) (Plate 11-A) shows clearly that the vast majority of the strip mine workings are of this coal seam. This is the major coal seam shown on the Generalized Stratigraphic Section, Page 1-8, and the Geologic Cross-Section (Figure 2) and separates the Pottsville Formation from the Allegheny Formation. Deep mine openings clearly indicate that deep mine activity was conducted in this layer also. Sub-surface waters following this coal seam collect at Porcupine Hollow either as a result of the geologic structure or due to being discharged from the openings from the abandoned deep mines. If the discharges from deep mines 101 and 102, 103, 108 and 109 could be completely eliminated, approximately 40% of the average daily acid load in Porcupine Hollow, including Porcupine Run, as

measured at Stations 23 and 24 would be removed, or nearly 51% of the average daily acid load as measured at the mouth of Dents Run. However, attempting to establish permanent seals of these deep mine openings would not appear to be an effective solution. Mine opening elevations as determined in the field were 1,418 for openings 101 and 102, 1,473 for 103, 1,402 for 108 and 1,512 for 109. Ground elevations, again determined in the field, for the highest point where saturated ground and possible ponding could occur for these deep mines were 1,672 for 101 and 102 and 103, 1,634 for 108 and 1,624 for 109. Therefore the potential heads for these mine openings were 254 feet for 101 and 102, 199 feet for 103, 232 feet for 108 and 112 feet for 109. Since sub-surface water is obviously following the down-dip of the coal seam, sealing of the mine openings would cause a build-up of head behind the seals. Without construction of very extensive water-tight barriers, the imposed heads would eventually cause ground waters to erupt elsewhere, possibly in a more undesirable form. Extensive drilling, information would be required to design the necessary barriers and the costs of drilling and barrier construction would be out of proportion with any predictable permanent results. Elimination or reduction of sub-surface flows by other means, namely recontouring and revegetation of strip mined areas to a more natural state would seem to present the optimum solution for abatement.

E. POLLUTION VS. FLOW

Normally it would be expected that an increase in stream flow due to runoff of surface waters would result in a decrease in acidity due to the diluting effect of the surface waters. Such was not the case. There did appear to be a tendency towards lower acidity values in the case of deep mine discharges with increased flows but the measured acidity in Porcupine Hollow, in particular, remained constant regardless of the amount of flow and, in some instances, even increased. The conclusion we draw from this is that the runoff of surface waters from active strip mines and from unreclaimed or partially reclaimed strip mine workings coupled with runoff from mine refuse piles contributes sufficient acidity to nullify any diluting effects. Since acidity in mg/l remained constant regardless of flow, the acid load in pounds per day varied directly with stream flow.

F. CONTRIBUTIONS FROM POLLUTION SOURCES:

Of the identifiable pollution sources where it was possible to obtain measurements of flow and acid load, four sources, 103, 107, 108 and 109, were classified as major sources as previously defined and the combined discharges of Sources 101 and 102 also constituted a major source. These sources contribute 2,135 pounds per day or 54.8% of the total average daily acid load of 3,898 pounds contributed to Dents Run by tributary streams. The remainder of the pollution enters Dents Run as sub-surface drainage or surface runoff in such a manner as to preclude pin-pointing the origination and measuring the quantity. Based on the various values obtained by measurement during dry weather periods, heavy rainfall periods and generally normal periods which provide the maximum, minimum and average daily acid loads respectively, other measurable minor sources, namely 110, 111, 112, and 113, account for 1.4%. of the total average daily acid load contribution. We estimate that 38% is from surface runoff over strip mined area and the 5.8% balance of the total average daily acid load contribution is from sub-surface drainage due to the geologic structure

as discussed previously. However, during heavy rainstorms and the sudden runoff resulting there from, the contributions vary

considerably. During these periods, Sources 101 and 102, 103, 107, 108 and 109 contribute 29.2% of the maximum daily acid load, Sources 110, 111, 112, and 113 provide 1.1%, sub-surface drainage decreases slightly to an estimated 5% and we estimate that surface drainage accounts for the balance of 64.5%.

G. DIVERSION OF SURFACE RUNOFF:

Since the major cause of pollution in Dents Run is the discharge from the aforementioned deep mine openings, two obvious solutions immediately present themselves. The first would be a complete dessation of the discharges from these mine openings which could be accomplished only by permanent seals of the mines and, as has been discussed previously in this report, appears to be impractical if not impossible. The second is a major reduction of the amount of surface water which enters the deep mines and is subsequently discharged. It would appear that this could be accomplished by recontouring and revegetation so as to obtain either a faster runoff of surface waters or a greater utilization of surface waters that are absorbed into the soil through the requirements for water of vegetation. Recontouring would include construction of diversion ditches in some areas to facilitate runoff and surface drainage and to eliminate or relieve ponding or accumulation of surface waters which occurs now due to the existing terrain. Recontouring, including diversion ditches, would have a two-fold effect. The increased rate of surface runoff will reduce the discharge from mine openings thereby reducing the

acid load in Porcupine Hollow and thence Dents Run. Secondly, a dilution during periods of heavy runoff will occur as a result of the greater runoff of better quality water achieved from regrading and revegetation. By directing a greater portion of rainfall into streams prior to absorption into the ground, subsequent discharge from the deep mine openings will be reduced. The evidence indicates that during periods of rainfall, although the total flow in the stream increases, the increase in discharges from deep mine openings is not proportional and yet the acid load increases and the acidity of the stream as expressed in milligrams per liter of parts per million remains constant. As has been mentioned previously, we attribute this to runoff during these periods from mine refuse piles and from unreclaimed strip mine workings. We believe that the elimination of the refuse piles and recontouring and revegetation of the strip mine workings will materially reduce the acid load in pounds per, day in Dents Run during rainfall periods.

H. TREATMENT OF DISCHARGES:

Treatment of the discharges from abandoned deep mine openings was considered, but the high iron content of these discharges renders treatment impractical, if not impossible, and certainly uneconomical. We also considered storing of discharges from the deep mines in a large retention pond or basin with subsequent discharge into the stream taking place during rainfall periods in order to take advantage of the diluting effects of surface runoff at these times. However, this also presents a serious impracticality in the operation of such a system in that the release of the impounded waters would seem to have to be controlled manually. Also, until such time as the surface runoff into the streams can be improved as to water quality, we would create a severe slugging situation during rainfall periods' while having a relatively unpolluted stream during dry weather flows.

RECOMMENDATIONS

A. POLLUTION SOURCES:

1. <u>Major Sources:</u>

a. The four major sources of pollution are the discharges from Deep Mine Openings 103, 108 and 109 and the flow into Porcupine Hollow of impounded water at Strip Mine Area 107. In addition, the combined discharges from Deep Mine Openings 101 and 102 constitute a major source. Maximum flows from these sources range from 22,000 gallons per day to 82,000 gallons per day and a total

of 261,000 gallons per day and occurred on the same date as the maximum recorded flow in Dents Run. The flow from these sources on this day was only 1.4% of the total flow in Dents Run, yet the acid load contributed on that day from these sources was 51.9% of the total. Average daily flow from these sources is 2.4% of the total average daily flow in Dents Run and average

daily acid load from these sources is 63% of the total average daily acid load in Dents Run.

b. Elevation differences between the mouths of the mine openings involved and the high point of the immediate terrain ranges from 112 feet to 254 feet and would indicate that, without extensive drilling information, sealing of these mines to prevent the discharge would not be advisable. Therefore, we recommend improving surface drainage in unreclaimed strip mine areas and randomly reclaimed strip mine areas and restoration of surface drainage in the deep mine areas through total reclamation of strip mined areas. Recontouring and revegetation of all strip mine workings affecting surface drainage in the areas of the major sources should be undertaken in order to reduce or eliminate percolation of surface waters into the deep mines with the subsequent discharge of heavy pollutants.

- c. Major Source 107 is the flow of water impounded outside the barrier and spoil pile of an active or recently active strip mine. Recontouring and revegetation is recommended here in order to restore normal surface drainage patterns, i.e., total reclamation.
- d. A tabulation of these sources is presented in Appendix C.
- e. Upon completion of mine refuse dump removal and strip mine reclamation, a monitoring program should be established to determine the effectiveness of the abatement program for the Dents Run Watershed.

2. Minor Sources:

A further reduction of acid waters in Dents Run and its tributaries can be achieved by elimination or reduction of the minor sources. Sources 104, 105, 106, 110, ill, 112 and 113 are deep mine discharges of varying quantity and severity. At 104, 105 and 106, flows are merely seepages downs lope from the mine openings and not measurable for quantity. Sources 110 through 113 are deep mine discharges averaging from 3,000 gallons per day to 12,000 gallons per day and the maximum daily acid load contribution from these sources is less than 2% of the total acid load. Recontouring and revegetation, as recommended for the strip mine workings for the major sources, is expected to achieve similar results for Sources 104, 105 and 106. Recontouring and revegetation of other strip mine workings as described in Paragraph (d) below is expected to achieve similar results for Sources 110 through 113.

- b. Sources 114 through 122 are mine refuse piles for which we recommend removal and disposal. A tabulation of these sources appears in Appendix C along with the specific recommendation for removal and disposal of each and an individual cost estimate therefore.
- c. Sources 123 through 125 are strip mines, either active, unreclaimed or randomly reclaimed. Recontouring and revegetation to as close to the natural state as possible is recommended, or total reclamation.

d. In addition, we recommend that all strip mine workings within the watershed area, with the exception of that

east of Little Bear Run as shown on Plate 9, be recontoured and revegetated, or totally reclaimed.

e. Upon completion of mine refuse dump removal and strip mine reclamation, a monitoring program should be established to determine the effectiveness of the abatement program for the Dents Run Watershed.

3. Surface Drainage

a. Recontouring and revegetation to the natural state will restore natural drainage patterns and eliminate acid runoff from strip mine workings.

B. IMPLEMENTATIONS:

The majority of strip mine workings to be recontoured and revegetated that affect Major Sources 101 and 102, 103, 107, 108 and 109 are located on privately owned lands as are the deep mines from which drainage is affected by these strip mine workings. Therefore, necessary rights of entry or suitable means of access must be obtained before work can commence.

C. SUB-SURFACE DRAINAGE:

As stated previously, we estimate that less than 10% of the pollution in Dents Run results from sub-surface drainage due to the geologic structure in the Porcupine Hollow sub-basin. Because of the geologic structure, it. will be impossible to completely eliminate acid contributions from this drainage.. However, since the sub-surface drainage results from absorption of surf ace waters, the amount of this drainage can be reduced by effecting a more rapid runoff of surface waters and eliminating ponding, therefore resulting in less waters percolating through the soil and following the impervious coal layer along the syncline to its collection point in Porcupine Hollow.

D. ANTICIPATED RESULTS:

We estimate that total reclamation of strip mine workings will result in a reduction of pollution from major sources of approximately 60% with the same being true of Minor Sources 110, 111, 112 and 113. For minor sources not specifically identified, we estimate a 20% reduction in pollution. For Minor Sources 114 through 122, the mine refuse dumps, we estimate an average 807 reduction from removal of the dumps and reclamation of strip mine areas. Further, we estimate that total reclamation by recontouring, revegetation and surface water diversion of strip mine areas will achieve a reduction of 80% of pollution contributions from presently unreclaimed areas and a reduction of 40% of pollution contribution from those areas which presently are random reclaimed.

E. CORRELATION WITH BENNETT BRANCH:

We would further recommend that an investigation into the effect of Dents Run on the pollution of Bennett Branch be made to determine what percentage of the average daily acid load in Bennett Branch is contributed by Dents Run. Such an investigation would involve establishing a correlation of flow and pollution in both streams over a given period. Such data

should be accumulated prior to embarking on a program involving a major expenditure to effect an abatement of pollution in Dents Run to ascertain the economic feasibility of the program. If the Dents Run contribution to Bennett Branch is relatively minor and abatement of pollution in Dents Run would not significantly reduce the pollution in Bennett Branch, the funds required for implementation of the Dents Run program might well be better utilized elsewhere.

COST ANALYSIS

Total strip mine reclamation is the recommendation of this report. However, it is also recommended that the removal of mine refuse dumps be correlated with strip mine reclamation by using mine refuse material as fill in recontouring of strip mine workings. Therefore, the cost estimate is presented in two phases, Phase A for mine refuse removal and Phase B for strip mine reclamation beyond the utilization of mine refuse.

PHASE	A	B
COST	\$171,700	\$2,794,000
% Total abatement of		
Acid Load in Watershed	3.72% 145 lbs/day	61.81% 2409 lbs/day

Summaries of Phase A and Phase B costs are presented on following pages. The estimated percent of pollution contribution for each source includes the measured value plus the estimated contribution from adjacent strip mine workings which we have recommended be totally reclaimed as the method for achieving abatement from all sources. This, in turn, has established the priority index for the various sources and produces a relationship between abatement costs and estimated percent of abatement expected.

SUB-BASIN	Dents Run	Porcupine Hollow	Porcupine Hollow	Porcupine Hollow						
EST, % POLLUTION ABATED	66.	.12	.15	.39	.53	.31	.37	.08	.78	3.72
EST. % ABATEMENT	72	86	88	88	89	89	89	37	87	
LSOD	\$ 47,700	8,500	8,800	14,500	21,800	14,000	15,300	8,800	32,300	\$171,700
RECOMMENDED ABATEMENT METHOD	Remove mine refuse dump- reclaim Strip Mine Area B	Remove mine refuse dump- partially reclaim Strip Mine Area A	Remove mine refuse dump- partially reclaim Strip Mine Area A	Remove mine refuse dump- partially reclaim Strip Mine Area A	Remove mine refuse dump- partially reclaim Strip Mine Area C	Remove mine refuse dump- partially reclaim Strip Mine Area C	Remove mine refuse dump- partially reclaim Strip Mine Area C	Remove mine refuse dump- reclaim Strip Mine Area E	Remove mine refuse dump- reclaim Strip Mine Area D	
EST. % POLLUTION	1.38	.14	.17	44	.60	.35	.42	.21	06.	
PR IOR ITY NUMBER	11	22	21	17	16	20	18	23	12	
SOURCE NUMBER	114	115	116	117	118	119	120	121	122	

PHASE A - COST SUMMARY

CA-2

.

PHASE B - COST SUMMARY STRIP MINE RECLAMATION	

SUB-BASIN	Porcupine Hollow	Porcupine Hollow	Porcupine Hollow	Porcupine Hollow	Porcupine Hollow	Porcupine Hollow	Porcupine Hollow
EST. % POLLUTION ABATED	2.81	8.83	.67	.35	.58	15.94	12.56
EST. % ABATEMENT	55	61	60	60	60	80	65
COST	\$ 36,000	200,000	4 9 1	1	1 2 3	865,000	696,000
ACRES	18	52	- ~	-	:	173	162
RECOMMENDED ABATEMENT METHOD	Total reclamation of adjacent strip mine workings	Total reclamation of adjacent strip mine workings	Total reclamation of adjacent strip mine workings (accomplished with Sources 103 & 109)	Total reclamation of adjacent strip mine workings (accomplished with Sources 103 & 109)	Total reclamation of adjacent strip mine workings (accomplished with Sources 103 & 109)	Total reclamation of adjacent strip mine workings.	Total reclamation of adjacent strip mine workings
EST. % POLLUTION (INC.STRIP MINES)	5.10	14.47	1.12	.59	. 76	19.92	19.32
PR IOR ITY NUMBER	Ś	4	14	19	15	1	2
SOURCE NUMBER	101 & 102	103	104	105	106	107	108

CA- 3

SUB-BASIN	Porcupine Hollow	Dents Run	Dents Run	Porcupine Hollow	Porcupine Hollow	Cole Draft	Cole Draft	Porcupine Hollow	
EST. % POLLUTION ABATED	11.97	1.19	.75	1.80	1.24	1.08	2.04		61.81
EST. % ABATEMENT	59	57	70	56	57	80	54	ê E	
COST	\$ 122 , 000	124,000	81,000	1.85,000	145,000	110,000	230,000	1 1 1	\$2,794,000
ACRES	46	32	18	46	36	25	70	8 6	
% TON STRIP RECOMMENDED ABATEMENT METHOD	Total reclamation of adjacent strip mine workings	Total reclamation of strip mine workings	Total reclamation of strip mine workings	Accomplished with 112 and 113					
EST. % POLLUTION (INC. STRIP MINES)	20.28	2.08	1.07	3.22	2.17	1.35	3.77		
PR IOR I TY NUMBER	с,	6	13	7	œ	10	9	24	
SOURCE I	109	110	111	112	113	123	124	125	

CA- 4